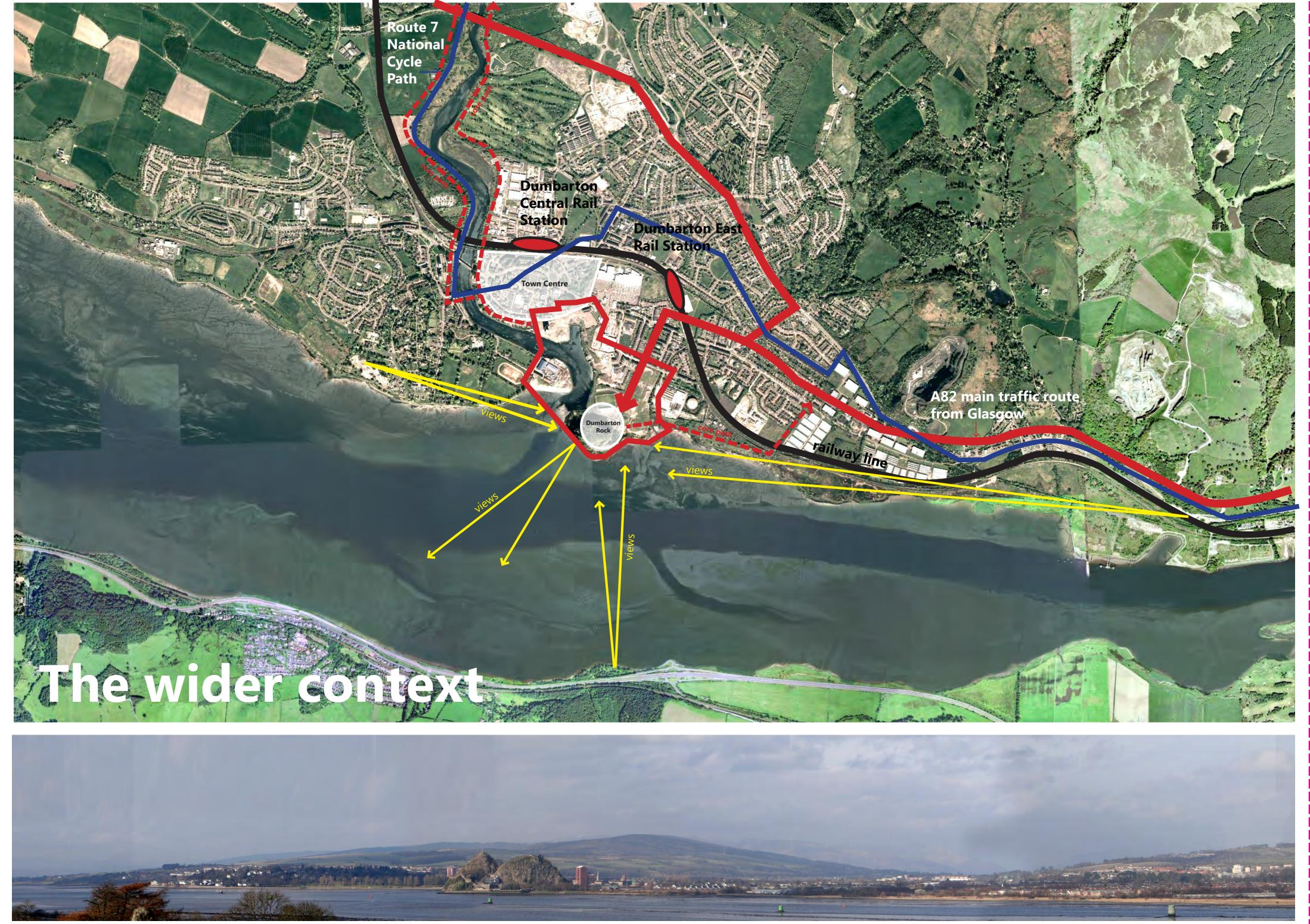


## ....present

### The wider area

We think that the following issues are important -what do you think ? have we missed anything?

- how do we make the most of Dumbarton Rock an important historical monument ?
- what would make pedestrian routes from rail stations to the Rock pleasant and accessible?
- what about the traffic and roads to Dumbarton Rock how can they be improved ?



Important views to Dumbarton Rock from M8 to south of Clyde Estuary







**Dumbarton East Station Entrance** 



View from riverside walkway at Levengrove Park


Dumbarton Central Entrance



Traffic route to Dumbarton Rock via Castle Street



Pedestrian routes through the town centre from station Charrette area from Levengrove Park



....present

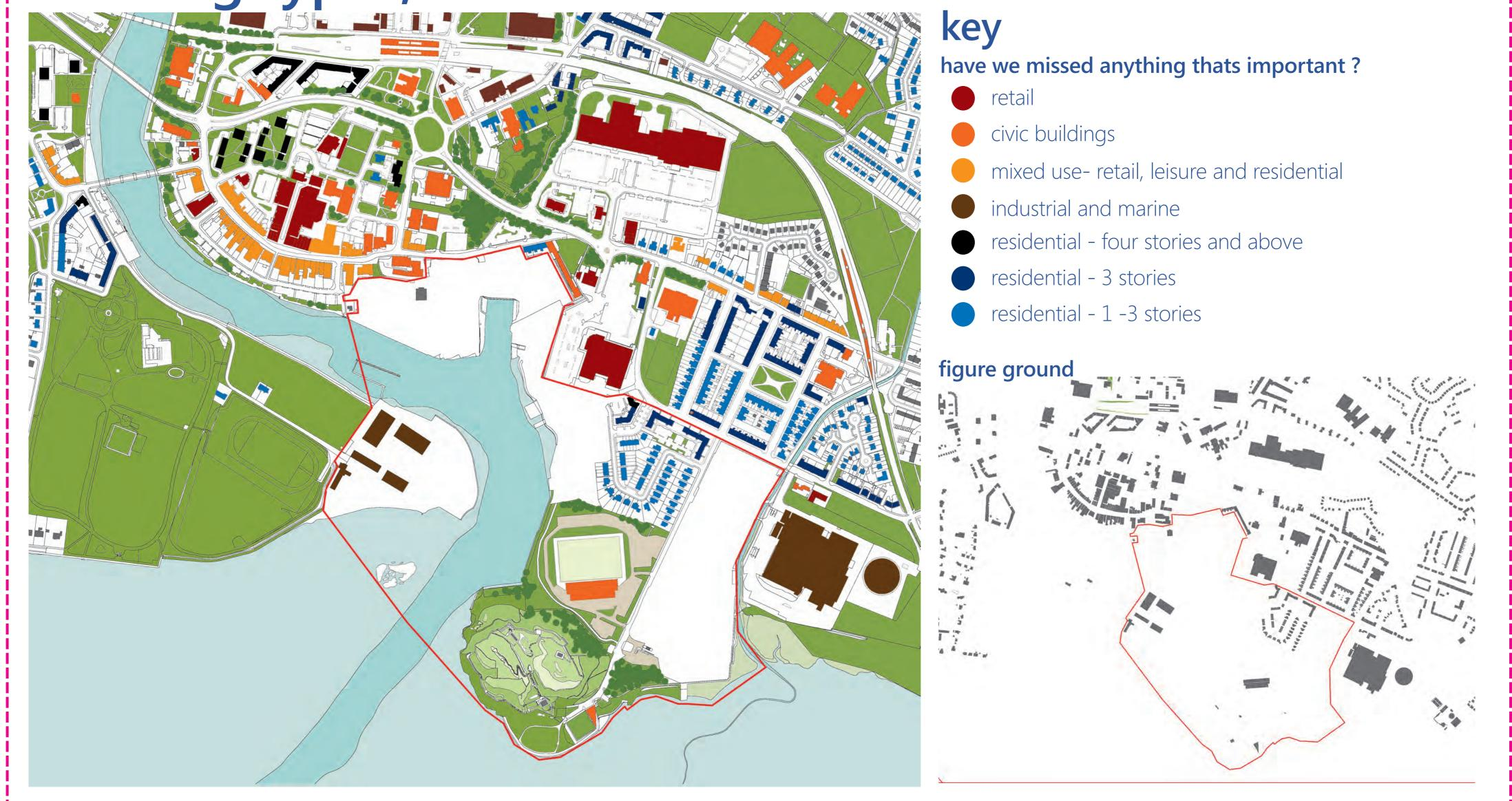
## The area around the charrette boundaries


We think that the following issues are important - what do you think? do you think we have missed anything?

- there is a proposed riverside walkway do you think this is a good idea ? detailed drawings are available to review
- do you think connections to the town centre along the riverside ?
- what do you think is the right size and scale of development at the riverside ?



## Building types, scale and uses



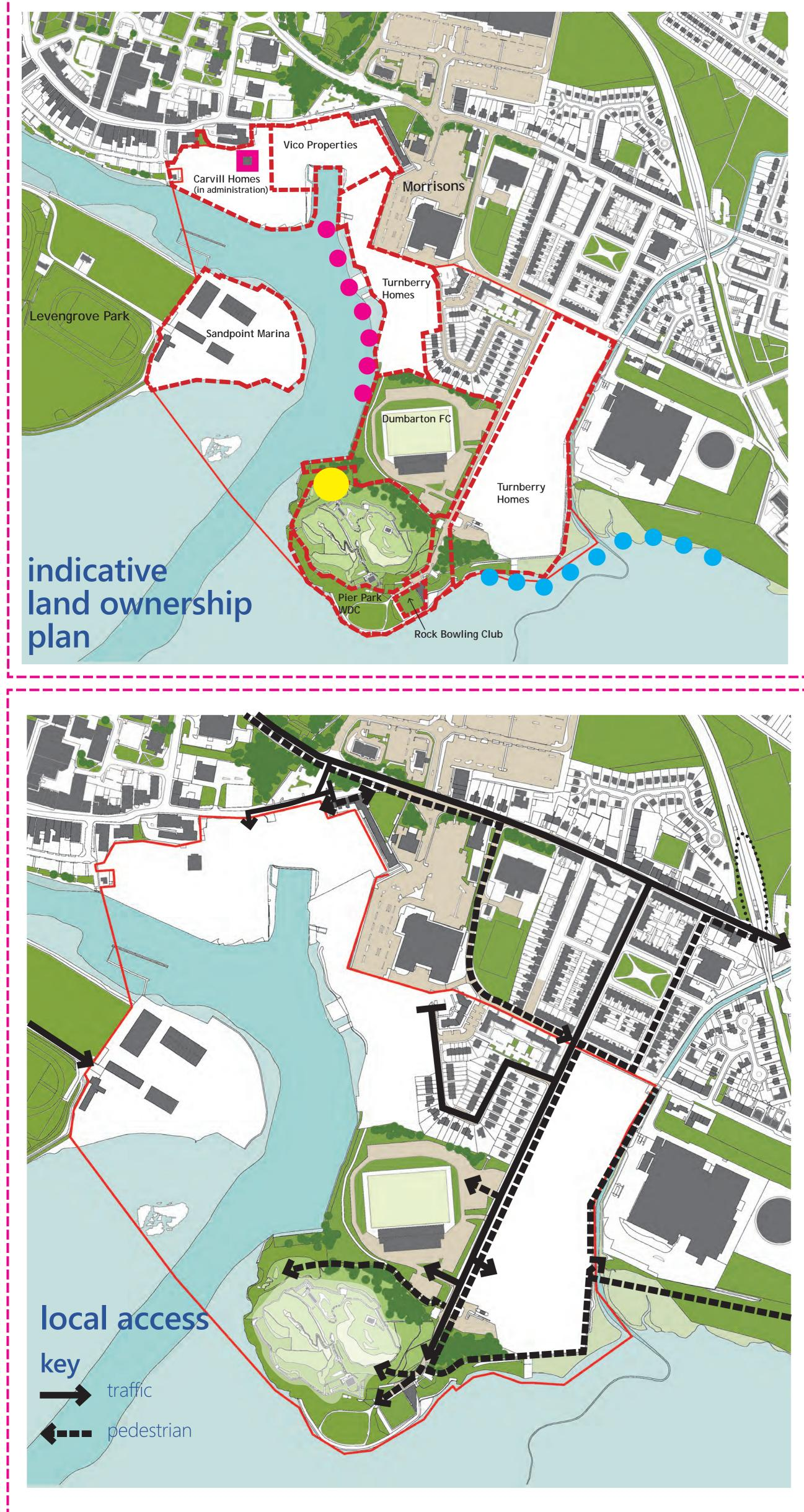


# ....present

## The charrette area

We are interested in developing proposals that take account of:

- views across and into the area
- improving access to and from the Rock
- connections to the town centre along the riverside
- what other issues do you think are important ?



### an important area for climbers





poor access route

bouldering

## heritage river frontage in poor condition



distillery tower



#### opportunities at foreshore walk